


Bentley Publishers presents


Jeep®: "The Legend" with Moses Ludel

Sept. 21 7pm at the Museum of Transportation, Brookline, MA.









Come and join Jeep vehicle authority and four-wheel drive expert Moses Ludel for his presentation Jeep: "The Legend" on Tuesday, September 21 at 7:00 pm as part of the Tuesday Night Lecture Series at the Lars Anderson Museum of Transportation in Brookline, MA.

Moses Ludel, author of *Jeep® Owner's Bible™*, and *Jeep CJ Rebuilder's Manuals*, 1946 to 1971, and 1972 to 1986, over 1,900 technical features for magazines such as *Jp*, *Off-Road*, and *Four-Wheeler*, former board member of Tread Lightly, and consultant to Jeep Corporation/MOPAR, has been actively involved with the Jeep brand since he parents purchased one new in 1964.

From the lightweight, military model MB to the 2004 Wrangler Rubicon, learn the history behind the company that have transformed a utility vehicle to a cultural icon and enthusiast vehicle.

Jeep: "The Legend" with Moses Ludel is sponsored by Bentley Publishers as part of the Museum of Transportation's Tuesday night lecture series.

The lecture begins at 7:00 pm, with the museum lawn opening at 6:00 pm, so bring your Jeep. Refreshments will be provided/available. For more information and directions, check out our website at www.bentleypublishers.com, Lars Anderson Museum of Transportation at www.mot.org., or e-mail peter.nason@bentleypublishers.com.

Check our website for other titles or call for our free catalog!



1734 Massachusetts Ave., Cambridge, MA 02138 USA Tel: 800-423-4595 • Fax: 617-876-9235 E-mail: sales@bentleypublishers.com Information that makes the difference®

Getting to the Museum

Directions from Boston/ North Shore

Take Route 93 South to Storrow Drive. Take the Fenway exit. Follow Outbound /Riverway signs to Boylston Street (taking a right off the ramp). Boylston St. will merge onto Brookline Ave. Follow Brookline Ave. to the Riverway/ Jamaica Way intersection. Turn left onto the Riverway (this will turn into the Jamaica Way). You will go through the intersection with Perkins Street (Max Warburg Sq.) and Jamaica Pond will appear on your right. Go 1/2 way around the rotary (Kelley Circle) and at the lights turn right onto Pond Street. Pond Street will turn into Newton Street. The museum is located in Larz Anderson Park on the right about a 1/2 mile from the rotary.

Directions from West (Rte. 128/ I-95)

Take Rte. 128/ I-95 to Rte. 9 towards Boston. You will eventually pass the Chestnut Hill Mall on your left. Six lights after the Mall, you come to a major intersection (approx. 5 miles from Rte 128/ Rte. 9 intersection). Take a right onto Lee St. (If you pass the reservoir on Rte. 9 you've gone to far). Follow Lee to it's end. This is Newton St. Turn left onto Newton St. Stay to the right around the bend. The museum is in Larz Anderson Park which is 1/4 mile on the left.

Directions from Boston/ South Shore

Take Rte. 3/ I-93 to exit 11. Granite Ave/Ashmont. Follow Granite Ave north to second traffic light, then turn left onto Rte. 203. Follow Rte. 203 (also called Gallivan and later Morton Blvd.) to the rotary where the Arborway and Rte. 203 meet. Follow the Arborway for 1/2 mile, merging left with traffic. You will come to a second rotary (Kelley Circle). Follow the rotary 3/4 of the way around to the light. Turn right onto Pond St./Newton Street. The museum is located in the park on the right 1/2 mile from the rotary.